Satellite-Based Precipitation Estimation at the Aviation Weather Center

Alex Korner, CIRA/NWS/AWC

Domestic Aviation Operations

Warnings



SIGMETS

- CONUS
- Coastal Waters

Advisories & Forecasts




- AIRMET
- TFM Convective Forecast
- Low-Level SIGWX

Collaboration



- CWSUs
- Airlines
- WFO

Desks



- Convective SIGMET
- TCF
- Turbulence
- Icing
- Clouds & Visibility

Meteorological Watch Office SIGMETs

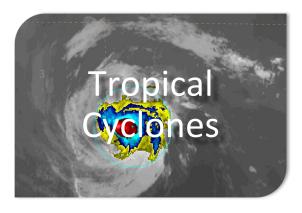






Widespread
Duststorm &
Sandstorms





International Aviation Operations

Warnings



SIGMETS

- Atlantic
- Pacific
- Gulf of Mexico& Caribbean

Forecasts



- Global Sig Weather (SIGWX)
- Area Forecasts
 - Gulf of Mexico
 - Caribbean

Collaboration



Global Met. Services

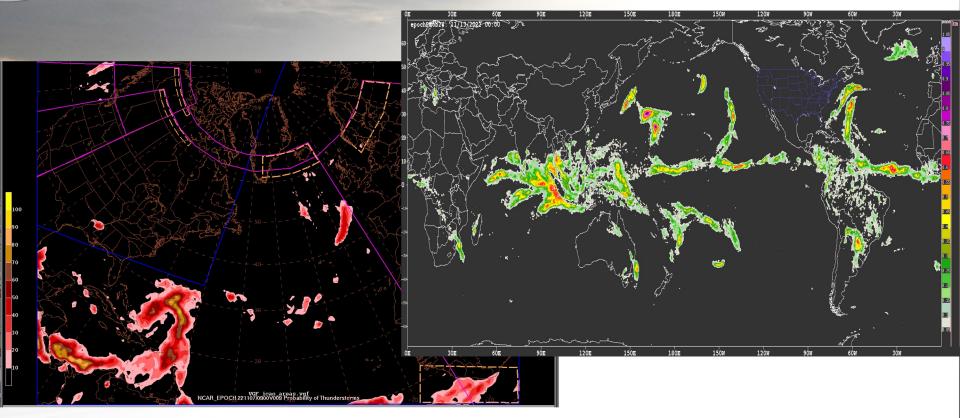
- UK, Canada, Brazil, Australia, NZ, Guam, Hawaii, Taiwan
- Japan

Desks

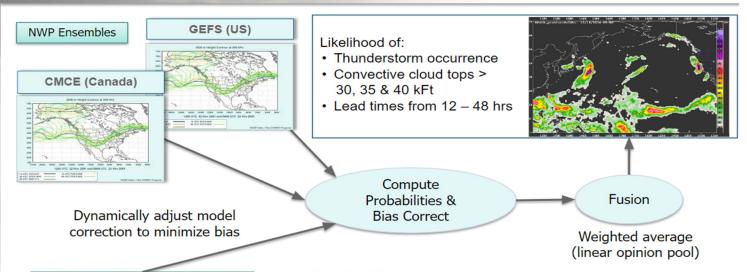


- Tropical
- SIGWX North
- SIGWX South

Ensemble Prediction of Oceanic Convective Hazards (EPOCH)



EPOCH Methodology



Observations weekly CMORPH, 2009-40

CMORPH Precipitation (mm/hr)

Application

Transoceanic flights require long lead-time weather outlooks.

EPOCH development supports International Standard requirements for probabilistic aviation weather guidance products.

Gaps/Needs - Icing

- Areas of stratiform precipitation under non-glaciated clouds is important for icing.
 - Perhaps a cloud product could highlight those areas where this occurs and the temperature profile is icing-friendly (0 through -40 degrees C)

- A use case would be if a satellite could tell us where/how much supercooled water is detected.
 - LW IR band from GOES-16 at AWC just shades the clouds that are determined to be in the SLD temperature range.

Gaps/Needs - TC

- Precip intensity could have utility to the tropical desk forecaster when issuing TS SIGMETs
 - A combination of cloud tops and precipitation intensity could be useful.

Questions?

Thank you!