



Joint Polar Satellite System Where is Earth's Water?

This activity educates students about the Water Cycle, the constant circulation of water around Earth. The Joint Polar Satellite System (JPSS), a collaborative effort between NOAA and NASA, monitors the movement of water throughout Earth's surface, oceans, and atmosphere in order to forecast local and regional weather. The data from these measurements provide the nation with accurate weather forecasts, hurricane warnings, and much more! Provided at the end of the lesson is a game to help students understand the never-ending process of Earth's Water Cycle.

Learning Objectives

Next Generation Science Standards (Grades K-4)

Performance Expectation	Disciplinary Core Ideas	Description
K-ESS2-1 Earth's Systems	ESS2.D: Weather and Climate	Weather is the combination of sunlight, wind, snow or rain, and temperature in a particular region at a particular time. People measure these conditions to describe and record the weather and to notice patterns over time.
2-PS1-1 Matter and Its Interactions	PS1.A: Structure and Properties of Matter	Different kinds of matter exist and many of them can be either solid or liquid, depending on temperature. Matter can be described and classified by its observable properties.
2-ESS2-3 Earth's Systems	ESS2.C: The Roles of Water in Earth's Surface Processes	Water is found in the ocean, rivers, lakes, and ponds. Water exists as solid ice and in liquid form.
2-PS1-4 Matter and Its Interactions	PS1.B: Chemical Reactions	Heating or cooling a substance may cause changes that can be observed. Sometimes these changes are reversible, and sometimes they are not.

Vocabulary

Water Cycle: The natural process through which water moves around Earth's surface, oceans, and atmosphere.

Water Vapor: Water in gas form.

States of Water: Solid, liquid and gas.

Phase Change: When water changes from one state

to another.

Melting: Water changing from solid to liquid.

Freezing: Water changing from liquid to solid.

Evaporation: Water changing from liquid to vapor, rising from the surface to the atmosphere.

Condensation: Water changing from vapor to liquid. The process forming clouds.

Precipitation: Water falling to Earth's surface as rain, snow, hail, etc.

Weather Forecast: A prediction of future weather.

Polar Orbit: An orbit in which a satellite circles Earth by passing above the North and South Poles.

www.nesdis.noaa.gov/jpss-education Updated February 2023

Lesson

» Water on Earth — What is the Water Cycle?

Earth is called the "Blue Planet" due to abundant water on its surface. In fact, water covers most of Earth's surface.

All life on Earth depends on water. Plants and animals absorb and drink water. We also use water to cook, clean, grow food, travel, and for much more. Water even makes up most of our body weight.

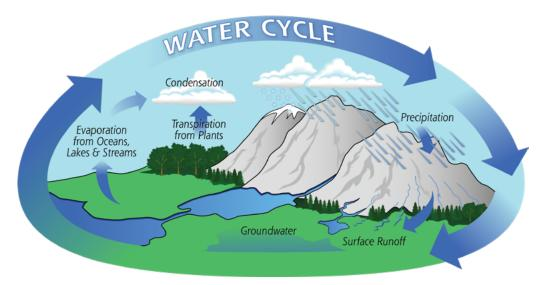
Water is constantly moving around Earth's surface, oceans and atmosphere. Scientists call this global process the water cycle.



The Galileo spacecraft took this image of Earth in 1990. The Pacific Ocean covers virtually all of the visible disk of Earth in the picture.

Image:

https://www.jpl.nasa.gov/images/earth-pacific-ocean/



The above image shows the Earth's water cycle. The water cycle is the movement of water around Earth's surface, oceans, and atmosphere. The water cycle has been going on for billions of years! JPSS monitors all the water vapor in the atmosphere and where it is moving.

Image: pmm.nasa.gov/education/sites/default/files/article_images/Water-Cycle-Art2A.png



JOINT POLAR SATELLITE SYSTEM (JPSS)

JPSS is the Nation's new generation polar-orbiting operational environmental satellite system. JPSS is a collaborative program between the National Oceanic and Atmospheric Administration (NOAA) and its acquisition agent, National Aeronautics and Space Administration (NASA).

- www.nesdis.noaa.gov/jpss
- f Facebook.com/JPSS.Program
- @JPSSProgram

» Solid, Liquid, and Gas — The Three States of Water

As water moves around the Earth, it can change into a solid (ice), liquid (rain) and gas (vapor). Scientists call solid, liquid, and gas the three states of water.

Solid ice is found in ice sheets, glaciers, and snow in the mountains or at the North and South Poles.

Liquid water is found in the oceans, rivers, lakes, streams and even underground.

Water vapor (or water in the gas state) is found in the clouds.

How Does Water Change into a Solid, Liquid or Gas?

When the temperature of water changes, so does its state. Scientists call a change from one state to another a phase change.

Melting occurs when solid ice or snow warms up and changes to liquid.

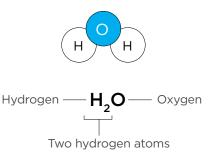
Freezing occurs when liquid water gets cold and changes to solid ice.

Evaporation occurs when liquid water warms up and changes to gas (or water vapor). When evaporation occurs, water vapor rises into the atmosphere.

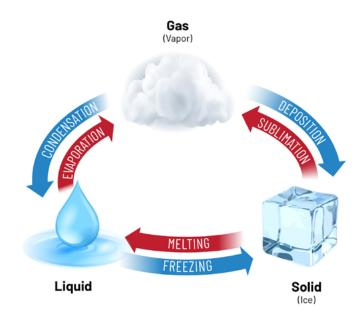
Condensation occurs when gas (or water vapor) cools down and changes to liquid. Condensation is the process forming clouds or water droplets on the outside of a window or glass of water.

The states and phase changes helping water move through Earth's surface, oceans and atmosphere make up the water cycle. Without the water cycle, water would stay in one place.

Water molecule



 H_2O is the chemical formula for water. A water molecule is made from two hydrogen atoms (H_2) and one oxygen atom (O).



The three states of water are solid (ice), liquid (rain), and gas (vapor). Melting, freezing, evaporation and condensation are four of the six phase changes of water.

» The Water Cycle and Weather

The water cycle helps plants grow, provides all life on Earth with fresh drinking water, and even influences the daily weather and climate.

Common weather factors such as heat, moisture, sunshine, wind, clouds, rain and snow are all influenced by how much water is in the atmosphere. If there is little water in the atmosphere, the will be no clouds, rain, or snow.

The water cycle is also responsible for severe weather events such as droughts, blizzards, and hurricanes.

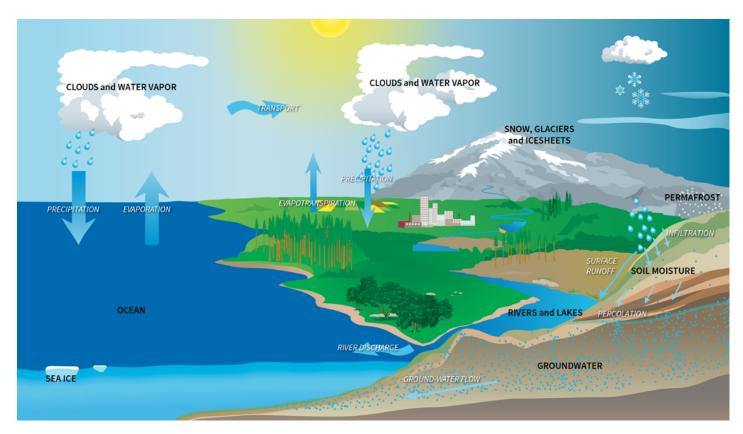
The weather affects our everyday lives and scientists want to find severe weather events before they occur. By using satellites to watch the water cycle from space, scientists can forecast weather.



Hurricane Lane, with its well-defined eye, was pictured as a category 5 storm southwest of the Hawaiian Islands as the International Space Station orbited above. Hurricanes form over warm ocean water in Earth's tropical regions. A category 5 is the most severe hurricane.

Image:

https://www.nasa.gov/image-feature/hurricane-lane-with-its-well-defined-eye



This image shows the many different paths of Earth's water cycle. For example, the Sun heats up liquid water in the ocean, causing it to evaporate from Earth's surface, and rise into the atmosphere as water vapor. As the water vapor cools, it condenses into liquid water droplets to form clouds, and falls again to the surface as precipitation. Precipitation is the scientific term for rain, snow, or hail.

Image: https://www.nasa.gov/feature/goddard/nasa-balances-water-budget-with-new-estimates-of-liquid-assets

» The Joint Polar Satellite System

The movement of water in the atmosphere can change the weather in a matter of minutes or hours. Scientists want to know what the weather will be hours and even days in advance, so it doesn't catch anyone by surprise.

In order to predict the weather, scientists use Earth observing satellites like the Joint Polar Satellite System (JPSS) to constantly monitor water as it changes states and moves throughout Earth's surface, oceans, and atmosphere.

How Does JPSS Monitor Earth's Water?

JPSS uses a polar orbit. In a polar orbit, a satellite circles the Earth by passing above the North and South Poles. While orbiting the poles, Earth spins underneath, allowing JPSS to observe the entire Earth and its water twice in one day.

JPSS uses scientific instruments to observe Earth's water. These instruments measure the amount of liquid water or water vapor in the oceans and atmosphere. JPSS can also measure the temperature of water anywhere on Earth. This helps scientists identify where a lot of water is and if it is a solid, liquid, or gas.

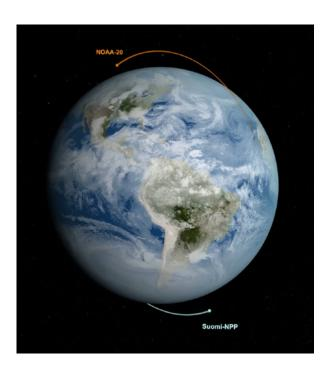
The water cycle has no beginning or end, but JPSS continues to monitor water across the entire Earth. This includes water in the oceans, rivers, lakes, glaciers, mountains, clouds, thunderstorms, blizzards, and even hurricanes!

Try playing the JPSS Water Cycle Game to learn how water moves around Earth!



Suomi-NPP, NOAA-20, and NOAA-21 are the 3 satellites in the Joint Polar Satellite System. NOAA-21, shown above, was launched from California's Vandenberg Air Force Base in 2022.

Image: https://www.nesdis.noaa.gov/current-satellite-missions/currently-flying/joint-polar-satellite-system



This image shows Suomi NPP and NOAA-20 in their polar orbits. Each satellite completes 14 polar orbits in one day. This allows JPSS to monitor the entire Earth twice a day.

Image: https://svs.gsfc.nasa.gov/4820

Water Cycle Game

OVERVIEW

Use your knowledge of Earth's water cycle to follow the many different paths a drop of water can take around Earth.

MATERIALS

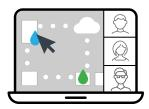
- 1 6 Players
- 6-sided die
- Game Board*
- Score Sheet*
- A game piece for moving around the board (from another game or a small item like a coin or bottle cap)

*Download from here:

www.nesdis.noaa.gov/ about/k-12-education/ jpss-education/watercycle-board-game

Full-color game board is 11" x 17". Alternative low-ink 2-page version is available.

Full activity lesson plan, game boards and supplement resources, including a digital game board for virtual gaming.



RULES

OBJECT OF THE GAME

Score the most points in 10 turns by moving through Earth's water cycle. Players gain points by landing on spaces representing Earth's water cycle. Each space is marked with the number of points it is worth.

PLAYER ORDER & STARTING POSITIONS

Players roll a 6-sided die to determine Player Order for each turn. The Player with the highest number chooses their starting position first and the Player with the lowest number chooses last. If more than 1 player roll the same number, each of those players roll again. The starting positions are the Clouds, Mountains, Glacier, Lake, River and Ocean (marked in rectangular spaces).

Players cannot choose the same starting position and don't gather points when rolling for starting position.

Hint: Choose a starting position that puts you close to a space with a lot of points!

MOVING YOUR PIECE

Players take turns rolling a 6-sided die based on player order.

Players can choose any path in order to win. However, players must follow the natural flow of Earth's water cycle (follow the arrows). Example: If you are in the Ocean, you cannot travel upstream into a River.

Players must move the same amount of spaces as their dice roll and collect the number of points of the space they land on. Example: If your turn ends on Clouds, you collect 1 point for that turn.

The **STORM ZONE** consists of the Rain Cloud, Thunderstorm, Tropical Disturbance, Tropical Depression, Tropical Storm, and Hurricane spaces.

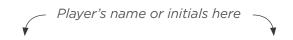
Hint: Lower dice rolls in the STORM ZONE will get you more points! *Careful:* If you land on the Rain Cloud space, you must follow the rain path back to the Ocean and work your way back to the STORM ZONE.

SCORING

Use the Score Sheet to keep track of your Score.

Water Cycle Game

SCORE SHEET



	Player 1	Player 2	Player 3	Player 4	Player 5	Player 6
Roll 1						
Roll 2						
Roll 3						
Roll 4						
Roll 5						
Roll 6						
Roll 7						
Roll 8						
Roll 9						
Roll 10						
TOTAL						

	Di1	DI	DI	Diament 4	Diam'r.	DI
	Player 1	Player 2	Player 3	Player 4	Player 5	Player 6
Roll 1						
Roll 2						
Roll 3						
Roll 4						
Roll 5						
Roll 6						
Roll 7						
Roll 8						
Roll 9						
Roll 10						
TOTAL						

	Player 1	Player 2	Player 3	Player 4	Player 5	Player 6
Roll 1						
Roll 2						
Roll 3						
Roll 4						
Roll 5						
Roll 6						
Roll 7						
Roll 8						
Roll 9						
Roll 10						
TOTAL						

	Player 1	Player 2	Player 3	Player 4	Player 5	Player 6
	1 layer i	1 layer 2	1 layer 5	1 layer 4	1 layer 5	1 layer o
Roll 1						
Roll 2						
Roll 3						
Roll 4						
Roll 5						
Roll 6						
Roll 7						
Roll 8						
Roll 9						
Roll 10						
TOTAL						